

Boost your performance and confidence with these topic-based exam questions

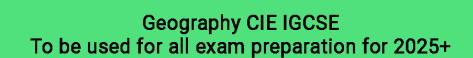
Practice questions created by actual examiners and assessment experts

Detailed mark scheme

Suitable for all boards

Designed to test your ability and thoroughly prepare you

Level: CIE IGCSE Geography Subject: Geography Topic: IGCSE Geography Type: Topic Question



GEOGRAPHY



-8

Key skills



Paper 1

Question 1

Study Fig. 5.2, a map of Hulhumalé, an island in the Maldives, and Fig. 5.3 which shows a new hotel being built. The new hotel is located at X in Fig. 5.2.

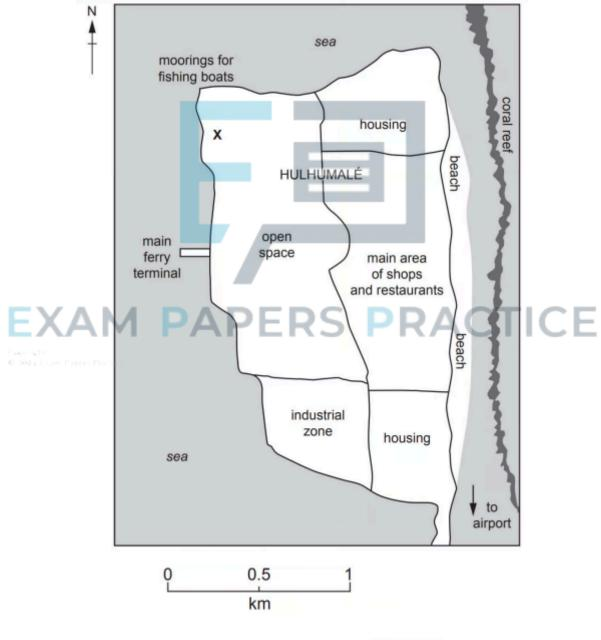


Fig. 5.2





- © 2004 Exam Papers Practice
- (ii) Suggest reasons why many people who live on Hulhumalé may **not** agree with the building of the new hotel.

[5] [8 marks]

[3]

Question 2

(i)

Study Figs. 5.2 and 5.3, which are photographs that were taken in GrandBaie, Mauritius.





© 2024 Core Papers Practice





Fig 5.3

(i) Using evidence from Figs. 5.2 and 5.3 only, describe the natural attractions of Grand Baie for tourists.

[3]

(ii) Suggest how tourism in Grand Baie may have negative impacts on local people and the natural environment.

[5] [8 marks]



Question 3

Study Fig. 6.2, which is an advert for a tourist resort in the Silvassa Forest Region in India (an LEDC).


	Fig 6.2
(i)	State three different types of job which are likely to have been created by tourism in the Silvassa Forest region.
	1
	2
	3

(ii) Explain how the local natural environment may be at risk from tourist resorts such as the one shown in Fig. 6.2.



Question 4

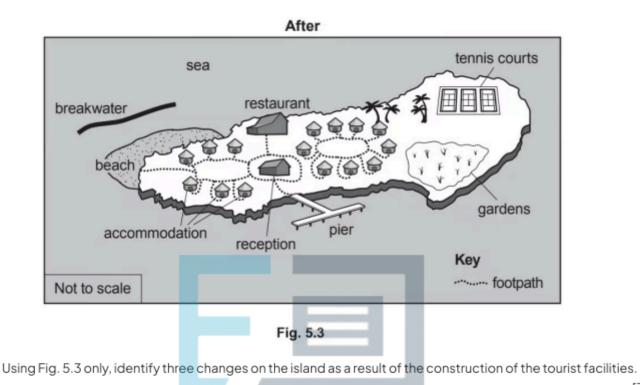
Study Fig. 5.3, which shows an island in the Indian Ocean before and after the construction of tourist facilities.



[3]

[5] [8 marks]





- (ii) Suggest how the local natural environment of the island shown in Fig. 5.3 may be at risk from tourism.

[5] [8 marks]

[3]

EXAM PAPERS PRACTICE

Question 5

(i)

Study Figs. 6.2 and 6.3 (Insert), which are photographs taken in national parks.





© 2024 Loan Pajers Practice





Fig. 6.2 was taken in the Lake District National Park in the UK.

Fig. 6.3 was taken in the Matopos National Park in Zimbabwe.

 Describe the natural attractions of the Lake District and Matopos National Parks which are shown in Figs. 6.2 and 6.3.

Fig. 6.2	 	 	 	 	•••	-		-	-			-	-	
Fig. 6.3	 	 	 	 		-			-				-	

[3]

(ii) Explain how national parks, such as those in Figs. 6.2 and 6.3, manage tourism.

[5] **[8 marks]**



Paper 2

Question 1

Study Fig.1.1 and 1.2 which are photographs taken in Corfu.



© 2024 Loain Papers Practic

Fig 1.1





Fig1.2

Using Fig.1.1 and 1.2 only, suggest human and physical (natural)features that attract tourists to Corfu.



Question 2

Describe the positive and negative environmental impacts of tourism

[4 marks]

Question 3

Suggest advantages of tourism for people living in South Africa.

[4 marks]



© 2024 Love Papers Practice

For more help visit our website https://www.exampaperspractice.co.uk/